GENERAL MEETING OF THE BOARD OF DIRECTORS OF THE CENTRAL TEXAS REGIONAL MOBILITY AUTHORITY

RESOLUTION NO. 20-074

AUTHORIZING THE EXECUTIVE DIRECTOR TO TAKE ALL NECESSARY ACTIONS TO AMEND THE DRAINAGE EASEMENT ON THE 290E MAINTENANCE YARD PROPERTY

WHEREAS, by Resolution No. 14-021, dated March 26, 2012, the Central Texas Regional Mobility Authority ("Mobility Authority") Board of Directors ("Board") approved the conveyance of a drainage easement on the Mobility Authority's 290E maintenance yard property at 8824 Old Manor Road, Austin, Texas 787245 for the benefit of the City of Austin as shown on Exhibit A (the "Drainage Easement"); and

WHEREAS, an adjacent property owner, JB 290 LTD, is developing the parcel located at 8721 Eastern Heights Boulevard, Austin, Texas 78724 for use as a future Travis County affordable housing project;

WHEREAS, JB 290 LTD has requested the Mobility Authority's permission to amend the limits of the Drainage Easement in order to assist with storm water flows from the proposed Travis County affordable housing project; and

WHEREAS, the requested amendment to the limits of the Drainage Easement will result in a reduction of the portion of the 290E maintenance yard property encumbered by a drainage easement; and

WHEREAS, to accommodate the request from JB 290 LTD and to reduce the portion of the 290E maintenance yard property encumbered by an easement, the Executive Director recommends amending the Drainage Easement as shown in Exhibit B hereto.

NOW, THEREFORE, BE IT RESOLVED that the Board hereby authorizes the Executive Director to take all necessary actions to amend the Drainage Easement at no additional cost to the Mobility Authority and consistent with the easement limits show in Exhibit B attached hereto.

Adopted by the Board of Directors of the Central Texas Regional Mobility Authority on the 9th day of November 2020.

Submitted and reviewed by:

Constitution House 9, 2020 16:44 CSTs

Geoffrey Petrov, General Counsel

Approved:

Robert W. Jenkins, Jr. Chairman, Board of Directors

<u>Exhibit A</u>



TRV 2014120671

County Reviewer Initials CityReviewer Initials

10

NOTICE OF CONFIDENTIALITY RIGHTS: If you are a natural person, you may remove or strike any or all of the following information from any instrument that transfers an interest in real property before it is filed for record in the public records: your Social Security number or your driver's license number.

DRAINAGE EASEMENT IN EXTRATERRITORIAL JURISDICTION

Date:	July 8,2014
Grantor:	Central Texas Regional Mobility Authority , a political subdivision of the State of Texas
Grantor's Address:	3300 N. IH-35, Suite 300 Austin, Texas 78705 Travis County
Governmental Unit:	Travis County, Texas, a Texas county, and upon annexation, CITY OF AUSTIN, TEXAS, a Texas home-rule municipal corporation situated in the counties of Hays, Travis, and Williamson
Governmental Unit's Address:	
Prior to annexation:	P.O. Box 178 Austin, Texas 78767 Travis County, Texas
After annexation:	P.O. Box 1088 Austin, Travis County, Texas 78767-1088
Easement Tract:	All that certain 0.357 acre parcel of land situated in Travis County, Texas, described in the attached <u>Exhibit A</u>
Easement Duration:	Perpetual
Easement Purpose:	To install, construct, operate, use, maintain, repair, modify, upgrade, monitor, inspect, replace, make connections with, remove, and decommission the Facilities
Facilities:	Drainage channels, drainage conveyance structures, and detention and water quality controls with all associated roads, gates, bridges, culverts, erosion control structures, and other appurtenances

Permitted Encumbrances:	Any easements, liens, encumbrances, and other matters not subordinated to the Easement Tract and of record in the Real Property Records of the Texas county in which the Easement Tract is located that are valid, existing, and affect the Easement Tract as of the Date
Non-Permitted Activity:	Installation, construction, operation, use, maintenance, repair, modification, upgrade, and replacement of any structure, building, retaining wall, or other similar improvement in the Easement Tract
Repairable Improvements:	Asphalt or concrete walkways, driveways, and parking areas at grade level that do not interfere in any material way or are not inconsistent with the rights granted the Governmental Unit under this Easement for the Easement Purpose as determined by the Governmental Unit in its reasonable discretion

Grantor, for **TEN AND NO/100 DOLLARS (\$10.00)** and other good and valuable consideration paid to Grantor, the receipt and sufficiency of which is acknowledged by Grantor, **GRANTS, SELLS, AND CONVEYS** to the Governmental Unit a non-exclusive easement in, over, under, on, and across the Easement Tract for the Easement Purpose as may be necessary or desirable subject to the Permitted Encumbrances, together with (i) the right of ingress and egress at all times over, on, and across the Easement Tract for use of the Easement Tract for the Easement Purpose, (ii) the right to eliminate any encroachments in the Easement Tract that interfere in any material way or are inconsistent with the rights granted the Governmental Unit under this Easement for the Easement Purpose as determined by the Governmental Unit in its reasonable discretion, and (iii) any and all rights and appurtenances pertaining to use of the Easement Tract (collectively, the "**Easement**").

TO HAVE AND TO HOLD the Easement to the Governmental Unit and Governmental Unit's successors and assigns for the Easement Duration and Easement Purpose; provided, however, Grantor reserves the right to enter upon and use any portion of the Easement Tract, but in no event shall Grantor enter upon or use any portion of the Easement Tract for any Non-Permitted Activity or in any other manner that interferes in any material way or is inconsistent with the rights granted the Governmental Unit under this Easement for the Easement Purpose as determined by Governmental Unit in its reasonable discretion. Governmental Unit shall be obligated to restore or replace to a good and functioning condition as determined by the Governmental Unit in its reasonable discretion only the Repairable Improvements which have been removed, relocated, altered, damaged, or destroyed as a result of Governmental Unit's use of the Easement Tract.

Grantor binds Grantor and Grantor's heirs, successors, and assigns to WARRANT AND FOREVER DEFEND the title to the Easement, subject to the Permitted Encumbrances, to the Governmental Unit against every person whomsoever lawfully claiming or to claim the Easement Tract or any part of the Easement Tract when the claim is by, through, or under Grantor, but not otherwise.

COA Form D-02.1- 2014-04 Page 2 –ETJ Drainage Easement

۰.

NOT NEEDED. NOT NEEDED. County Reviewer Initials/City Reviewer Initials

Except where the context otherwise requires, *Grantor* includes *Grantor's heirs, successors, and assigns* and *Governmental Unit* includes *Governmental Unit's employees, agents, consultants, contractors, successors, and assigns*; and where the context requires, singular nouns and pronouns include the plural.

--- The remainder of this page is intentionally blank ---

Nor Nee Den, All Act (B) County Reviewer Initials/City Reviewer Initials

COA Form D-02.1-2014-04 Page 3 –ETJ Drainage Easement Executed effective the Date first above stated.

Central Texas Regional Mobility Authority, a political subdivision of the State of Texas

Name: Mike Heiligenstein Title: Executive Director

STATE OF TEXAS§COUNTY OF TRAVIS§

Before me, the undersigned notary, on this day personally appeared Mike Heiligenstein, Executive Director of the Central Texas Regional Mobility Authority, known to me through valid identification to be the person whose name is subscribed to the preceding instrument and acknowledged to me that the person executed the instrument in the person's official capacity for the purposes and consideration expressed in the instrument.

Given under my hand and seal of office on the 3^{+5} day of July, 2014. JENNIFER ANNE GUERNICA Notary Public, State of Texas **My Commission Expires** June 22, 2016 lic. State of Texas **APPROVED AS TO FORM: REVIEWED:** CITY OF AUSTIN, TEXAS **CITY OF AUSTIN, TEXAS** LAW DEPARTMENT PLANNING AND DEVELOPMENT REVIEW DEPARTMENT Bv: Bv: Name: Ċ, Name 7Í Title: Assistant City Attorney Title: Sineer Nee bed. NOT **TRAVIS COUNTY** TEXAS By: Name: Title: Not Needed County Reyre ewer Initials/C eviewer Initials COA Form D-02.1-2014-04 Page 4 - ETJ Drainage Easement

AFFIDAVIT THAT THERE IS NO LIEN AGAINST THE REFERENCED PROPERTY

STATE OF TEXAS §
COUNTY OF TRAVIS §

BEFORE ME, the undersigned notary public, on this day personally appeared Mike Heiligenstein, Executive Director of the Central Texas Regional Mobility Authority, who being known to me duly sworn, stated as follows:

1. "My name is Mike Heiligenstein. I am the Executive Director of the Central Texas Regional Mobility Authority ("CTRMA") and am authorized by the CTRMA to make this affidavit. I am above the age of eighteen years, have never been convicted of a felony or a crime of moral turpitude, am of sound mind and am fully qualified to make this Affidavit. I have personal knowledge of the facts contained herein as an employee of the entity that holds title to the property and I have recently reviewed the CTRMA's records of ownership of this property."

2. "There is no lien held by any person, including any bank or similar corporate person, against the property described on the attached and incorporated **EXHIBIT** "A"."

"Further Affiant sayeth not."

Central Texas Regional Mobility Authority

heligenetur


Mike Heiligenstern Executive Director

Page 3 of 4

State of Texas County of Travis § §

SUBSCRIBED AND SWORN TO BEFORE ME on this day of <u>JUQ</u>, 2014 by Mike Heiligenstein, Executive Director of the Central Texas Regional Mobility Authority, in the capacity and for the purposes and consideration recited herein, to certify which witness my hand and official seal.

as



AFTER RECORDING, RETURN TO:

City of Austin Planning and Development Review Department P.O. Box 1088 Austin, Texas 78767 Project Name: <u>290 East Maintenance Yard</u> Attn: <u>Tay Baker</u> [Project Manager] CIP No. <u>59-2013-0309 D</u> [if applicable] EXHIBIT "▶ "

۰,

DESCRIPTION FOR DRAINAGE EASEMENT

DESCRIPTION OF 0.357 OF ONE ACRE OR 15,561 SQUARE FEET OF LAND OUT OF THE LUCAS MUNOS SURVEY NO. 55, ABSTRACT NO. 513, IN AUSTIN, TRAVIS COUNTY, TEXAS, SAID 0.357 OF ONE ACRE TRACTT BEING A PORTION OF THAT TRACT OF LAND DESCRIBED AS 10.000 ACRES IN A DEED TO CENTRAL TEXAS REGIONAL MOBILITY AUTHORITY, OF RECORD IN DOCUMENT NO. 2012172636, OFFICIAL PUBLIC RECORDS, TRAVIS COUNTY, TEXAS; SAID 0.357 OF ONE ACRE OF LAND BEING MORE PARTICULARLY DESCRIBED BY METES AND BOUNDS AS FOLLOWS:

BEGINNING at a calculated point at the northeast corner of this tract, same being in the north line of said Central Texas Regional Mobility Authority tract and a south line of that tract described as 49.985 acres in a deed to JB 290, Ltd., of record in Document No. 2012156891, Official Public Records, Travis County, Texas, from which a 1/2" iron rod found with a plastic cap ("McGray McGray") at the northeast corner of said Central Texas Regional Mobility Authority tract, same being an interior ell corner in said JB 290 tract bears N84°02'32"E 207.52 feet; said point of beginning having a Texas State Plane Coordinate (Texas Central Zone, NAD83, US feet, combined scale factor of 1.00011) grid valued of N=10,093,491.84, E=3,147,462.33;

THENCE, with the south line of this tract, crossing said Central Texas Regional Mobility Authority tract, the following four (4) courses, numbered 1 through 4;

- 1. S08°50'38"W 50.06 feet to a calculated point;
- 2. S84°48'03"W 169.09 feet to a calculated point;
- 3. S76°47'59"W 149.73 feet to a calculated point; and
- 4. S77°16'52"W 276.25 feet to a calculated point at the southwest corner of this tract, same being in the west line of said Central Texas Regional Mobility Authority tract and an east line in said JB 290 tract, from which a 1/2" iron rod found with a plastic cap ("McGray McGray") at the southwest corner of said Central Texas Regional Mobility Authority tract and an exterior ell corner in said JB 290 tract bears S05°32'04"E 562.14 feet;

THENCE, with the west line of this tract and said Central Texas Regional Mobility Authority tract and an east line of said JB 290 tract, N05°32'04"W 25.20 feet to a calculated corner at the most westerly northeast corner of this tract, from which a 1/2" iron rod found with a plastic cap ("McGray McGray") at the northwest corner of said Central Texas Regional Mobility Authority tract and an interior ell corner in said JB 290 tract bears N05°32'04"W 72.36 feet;

THENCE, with the north line of this tract, 25 feet parallel and north of the south line of this tract, crossing said Central Texas Regional Mobility Authority tract, the following four (4) courses, numbered 1 through 4;

- 1. N77°16'52"E 273.00 feet to a calculated point;
- 2. N76°47'59"E 151.37 feet to a calculated point;
- 3. N84°48'03"E 151.32 feet to a calculated point; and
- 4. N08°50'38"E 23.93 feet to a calculated point at a northeast corner of this tract, same being in the north line of said Central Texas Regional Mobility Authority tract and a south line of said JB 290 tract;

THENCE, with the north line of this tract and said Central Texas Regional Mobility Authority tract and a south line of said JB 290 tract, N84°02'32"E 25.86 feet to the POINT OF BEGINNING and containing 0.357 of one acre or 15,561 square feet, more or less, within these metes and bounds.

Bearing Basis Note

All bearings are based on the Texas State Plane Coordinate System, Central Zone, NAD83(93) HARN. All distances and coordinates were adjusted to surface using a combined scale factor of 1.00011.

SURVEYED BY:

McGRAY & McGRAY LAND SURVEYORS, INC. 3301 Hancock Dr., Ste. 6 Austin, TX 78731 (512) 451-8591

CHRIS CONRAD Soza Surve 02/05/2014

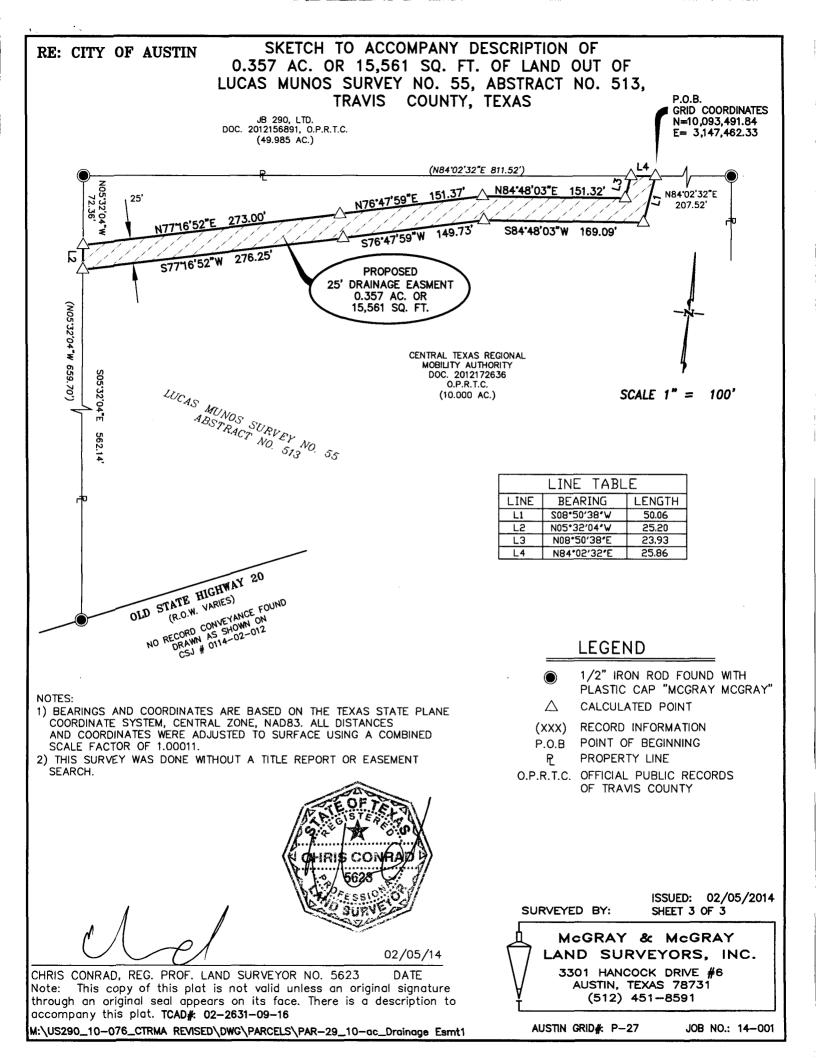
Chris Conrad, Reg. Professional Land Surveyor No. 5623 Date Note: This copy of this description is not valid unless an original signature through an original seal appears on its face. There is a plat to accompany this description. Year 2014/Descriptions/US 290 (Travis) CTRMA/Maint Yard Drainage Easements/0.357 AC Issued 02/05/2014

> AUSTIN GRID P-27 TCAD# 02-2631-09-16

ELD NOTES REVIEWED CLACK DANKL Data 26.19.201

eineering Support Section artment of Public Works Transportation

Page 2 of 3



Recorders Memorandum-At the time of recordation this instrument was found to be inadequate for the best reproduction, because of illegibility, carbon or photocopy, discolored paper, etc. All blockouts, additions and changes were present at the time the instrument was filed and recorded.

FILED AND RECORDED

OFFICIAL PUBLIC RECORDS

ana DeBeauroir

Aug 13, 2014 10:24 AM 2014 SCOTTR: \$62.00 Dana DeBeauvoir, County Clerk Travis County TEXAS

2014120671

, ¹

, **t**

i

<u>Exhibit B</u>

This Amended and Restated Drainage Easement in Extraterritorial Jurisdiction replaces the Drainage Easement in Extraterritorial Jurisdiction recorded in Document No. 2014120671 of the Official Public Records of Travis County, Texas

٠,

NOTICE OF CONFIDENTIALITY RIGHTS: If you are a natural person, you may remove or strike any or all of the following information from any instrument that transfers an interest in real property before it is filed for record in the public records: your Social Security number or your driver's license number.

AMENDED AND RESTATED DRAINAGE EASEMENT IN EXTRATERRITORIAL JURISDICTION

Date:	November 10, 2020
Grantor:	Central Texas Regional Mobility Authority , a political subdivision of the State of Texas
Grantor's Address:	3300 N. IH-35, Suite 300 Austin, Travis County, Texas 78705
Governmental Unit:	Travis County, Texas, a Texas county, and upon annexation, CITY OF AUSTIN, TEXAS, a Texas home-rule municipal corporation situated in the counties of Hays, Travis, and Williamson
Governmental Unit's Address: Prior to annexation:	P.O. Box 178 Austin, Travis County, Texas 78767
After annexation:	P.O. Box 1088 Austin, Travis County, Texas 78767-1088
Easement Tract:	All that certain 0.285 acre parcel of land situated in Travis County, Texas, described in the attached Exhibit A
Easement Duration:	Perpetual
Easement Purpose:	To install, construct, operate, use, maintain, repair, modify, upgrade, monitor, inspect, replace, make connections with, remove, and decommission the Facilities
Facilities:	Drainage channels, drainage conveyance structures, and detention and water quality controls with all associated roads, gates, bridges, culverts, erosion control structures, and other appurtenances

Permitted Encumbrances:	Any easements, liens, encumbrances, and other matters not subordinated to the Easement Tract and of record in the Real Property Records of the Texas county in which the Easement Tract is located that are valid, existing, and affect the Easement Tract as of the Date
Non-Permitted Activity:	Installation, construction, operation, use, maintenance, repair, modification, upgrade, and replacement of any structure, building, retaining wall, or other similar improvement in the Easement Tract
Repairable Improvements:	Asphalt or concrete walkways, driveways, and parking areas at grade level that do not interfere in any material way or are not inconsistent with the rights granted the Governmental Unit under this Easement for the Easement Purpose as determined by the Governmental Unit in its reasonable discretion

Grantor, for TEN AND NO/100 DOLLARS (\$10.00) and other good and valuable consideration paid to Grantor, the receipt and sufficiency of which is acknowledged by Grantor, GRANTS, SELLS, AND CONVEYS to the Governmental Unit a non-exclusive easement in, over, under, on, and across the Easement Tract for the Easement Purpose as may be necessary or desirable subject to the Permitted Encumbrances, together with (i) the right of ingress and egress at all times over, on, and across the Easement Tract for use of the Easement Tract for the Easement Purpose, (ii) the right to eliminate any encroachments in the Easement Tract that interfere in any material way or are inconsistent with the rights granted the Governmental Unit under this Easement for the Easement Purpose as determined by the Governmental Unit in its reasonable discretion, and (iii) any and all rights and appurtenances pertaining to use of the Easement Tract (collectively, the "Easement").

TO HAVE AND TO HOLD the Easement to the Governmental Unit and Governmental Unit's successors and assigns for the Easement Duration and Easement Purpose; provided, however, Grantor reserves the right to enter upon and use any portion of the Easement Tract, but in no event shall Grantor enter upon or use any portion of the Easement Tract for any Non-Permitted Activity or in any other manner that interferes in any material way or is inconsistent with the rights granted the Governmental Unit under this Easement for the Easement Purpose as determined by Governmental Unit in its reasonable discretion. Governmental Unit shall be obligated to restore or replace to a good and functioning condition as determined by the Governmental Unit in its reasonable discretion only the Repairable Improvements which have been removed, relocated, altered, damaged, or destroyed as a result of Governmental Unit's use of the Easement Tract. So long as the Easement Tract is located in the City of Austin's extra-territorial jurisdiction, the City hereby assigns its interest in this Easement to Travis County. At such time as the Easement Tract is annexed into the City's full purpose jurisdiction, all rights and responsibilities of Travis County shall revert to the City.

Grantor binds Grantor and Grantor's heirs, successors, and assigns to WARRANT AND FOREVER DEFEND the title to the Easement, subject to the Permitted Encumbrances, to the Governmental Unit against every person whomsoever lawfully claiming or to claim the Easement Tract or any part of the Easement Tract when the claim is by, through, or under Grantor, but not otherwise.

Except where the context otherwise requires, *Gran/or* includes *Grantor's heirs, successors, and assigns* and *Governmental Unit* includes *Governmental Unit's employees, agents, consultants, contractors, successors, and assigns;* and where the context requires, singular nouns and pronouns include the plural.

--- The remainder of this page is intentionally blank ---

Executed effective the Date first above stated.

Central Texas Regional Mobility Authority, a political subdivision of the State of Texas

By: Name: Mike Heiligenstein

Title: Executive Director

STATE OF TEXAS§COUNTY OF TRAVIS§

Before me, the undersigned notary, on this day personally appeared Mike Heiligenstein, Executive Director of the Central Texas Regional Mobility Authority, known to me through valid identification to be the person whose name is subscribed to the preceding instrument and acknowledged to me that the person executed the instrument in the person's official capacity for the purposes and consideration expressed in the instrument.

Given under my hand and seal of office on the 10^{44} day of November, 2020.



Notary Public, State of Texas

County Reviewer Initials City Reviewer Initials

AFFIDAVIT THAT THERE IS NO LIEN AGAINST THE REFERENCED PROPERTY

STATE OF TEXAS §
COUNTY OF TRAVIS §

BEFORE ME, the undersigned notary public, on this day personally appeared Mike Heiligenstein, Executive Director of the Central Texas Regional Mobility Authority, who being known to me duly sworn, stated as follows:

1. "My name is Mike Heiligenstein. I am the Executive Director of the Central Texas Regional Mobility Authority ("CTRMA") and am authorized by the CTRMA to make this affidavit. I am above the age of eighteen years, have never been convicted of a felony or a crime of moral turpitude, am of sound mind and am fully qualified to make this Affidavit. I have personal knowledge of the facts contained herein as an employee of the entity that holds title to the prope11y and I have recently reviewed the CTRMA's records of ownership of this property."

2. "There is no lien held by any person, including any bank or similar corporate person, against the property described on the attached and incorporated **EXHIBIT** "A"."

"Further Affiant sayeth not."

Central Texas Regional Mobility Authority

ter

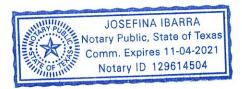
Name: Mike Heiligenstein Title: Executive Director

City of Austin, Drainage Easement, March 8, 2012

STATE OF TEXAS§COUNTY OF TRAVIS§

Before me, the undersigned notary, on this day personally appeared Mike Heiligenstein, Executive Director of the Central Texas Regional Mobility Authority, known to me through valid identification to be the person whose name is subscribed to the preceding instrument and acknowledged to me that the person executed the instrument in the person's official capacity for the purposes and consideration expressed in the instrument.

Given under mv hand and seal of office on the 10^{14} day of November 2020.



Notary Public, State of Texas

A METES AND BOUNDS DESCRIPTION OF: **DRAINAGE EASEMENT - 0.285 ACRES**



BEING a 0.285 acre (12,395 square feet) tract of land situated in the Lucas Munos Survey No. 55, Abstract No. 513, City of Austin, Travis County, Texas; being a portion of a called 10.000 acre tract described to Central Texas Regional Mobility Authority as shown on Instrument recorded in Document No. 2012172636 of the Official Public Records of Travis County, Texas; and also being a portion of Lot 2, Block B, Terrace at Walnut Creek Section One, as shown on plat recorded in Document No. 201600133 of the Official Public Records of Travis County, Texas; and being more particularly described as follows:

COMMENCING at a 1/2 inch iron rod with plastic Surveyor's cap stamped "PAYNE 6064" found in the east right-of-way line of Eastern Heights Boulevard (70' R.O.W. Width), at a southwest corner of the remainder of a called 49.985 acre tract of land described to JB 290 LTD as shown in Instrument recorded in Document No. 2012156891 of the Official Public Records of Travis County, Texas; and at the northwest corner of said Lot 2, Block B;

THENCE, North 84°04'11" East, along the south line of said remainder of 49.985 acre tract, a distance of 302.70 feet to a point for the POINT OF BEGINNING and a northwest corner of this easement;

THENCE, North 84°04'11" East, a distance of 71.26 feet to a point for the northeast corner of this easement;

THENCE, over and across said 10.000 acre tract the following four (4) courses and distances:

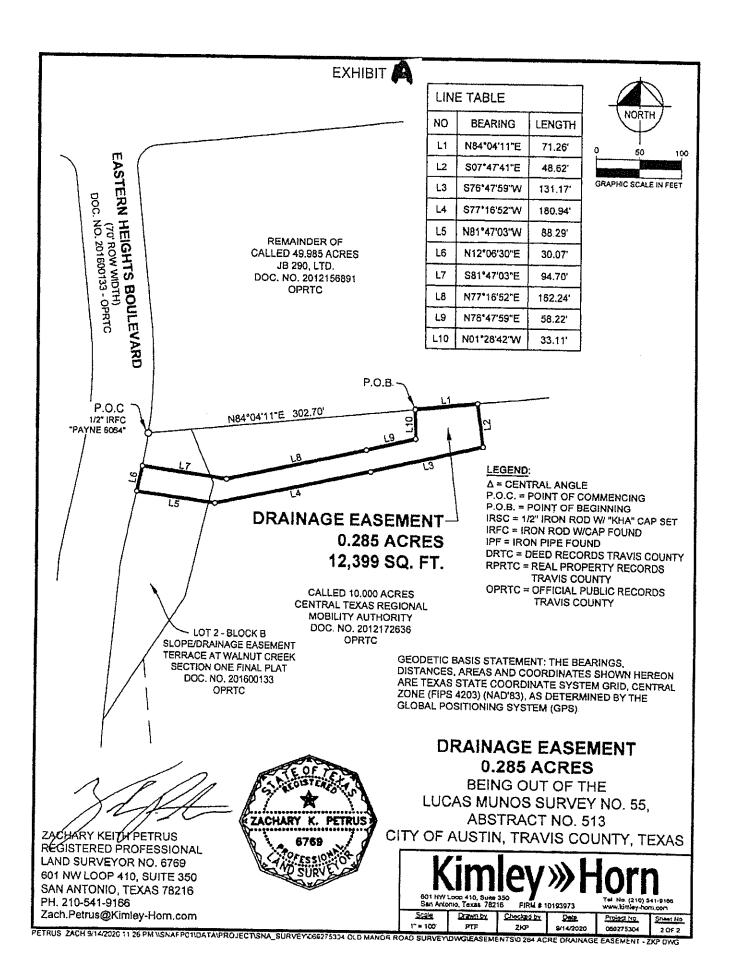
- 1. South 07°47'41" East, a distance of 48.62 feet to a point for the southeast corner of this easement;
- 2. South 76°47'59" West, a distance of 131.17 feet to a point for an angle comer of this easement;
- 3. South 77°16'52" West, a distance of 180.94 feet to a point for an angle corner of this easement;
- 4. North 81°47'03" West, into, over, and across said Lot 2, a distance of 88.29 feet to a point in the east right-of-way line of said Eastern Heights Boulevard, for the southwest corner of this easement;

THENCE, North 12°06'30" East, along the east right-of-way line of said Eastern Heights Boulevard, a distance of 30.07 feet to a point for a northwest corner of this tract;

THENCE, over and across said Lot 2, Block B and said 10.000 acre tract the following four (4) courses and distances

- 1. South 81°47'03" East, a distance of 94.70 feet to a point for an angle corner of this easement;
- 2. North 77°16'52" East, a distance of 162.24 feet to a point for an angle corner of this easement;
- 3. North 76°47'59" East, a distance of 58.22 feet to a point for an angle corner of this easement;
- 4. North 01°28'42" West, a distance of 33.11 feet to the POINT OF BEGINNING and containing or 0.285 acres of land in Travis County, Texas. The basis of bearing for this description is the Texas State Plane Coordinate System GRID, Central Zone (FIPS 4203) (NAD'83). All distances are on the GRID and shown in U.S. Survey Feet. This document was prepared in the office of Kimley-Horn and Associates, Inc. in San Antonio, Texas.

DRAINAGE EASEMENT 0.285 ACRES BEING OUT OF THE LUCAS MUNOS SURVEY NO. 55. ABSTRACT NO. 513 PETRU CITY OF AUSTIN, TRAVIS COUNTY, TEXAS ZAÇHARY KEITH PETRUS **REGISTERED PROFESSIONAL** LAND SURVEYOR NO. 6769 601 NW LOOP 410, SUITE 350 SAN ANTONIO, TEXAS 78216 PH. 210-541-9166 Tel No. (210) 541-9168 Zach Petrus@Kimley-Horn.com Scale Drawn by Checked by Project No Sheet No N/A PTF ZKP 9/14/2020 069275304 PETRUS. ZACH 9/14/2020 11 26 PM IISNAFPOINDATAIPROJECTISNA_SURVEY069275304-OLD MANOR ROAD SURVEYDWGEASEMENTSID 284 ACRE DRAINAGE EASEMENT - ZKP DWG 1 OF 2



AFTER RECORDING, PLEASE RETURN TO:

,

City of Austin Development Services Department P.O. Box 1088 Austin, Texas 78767

PROJECT INFORMATION:

Project Name:Old Manor FlatsProject Case Manager:Jeremy SiltalaSite Plan No.:SP-2019-0605D

AFTER RECORDING, PLEASE RETURN TO:

City of Austin Development Services Department P.O. Box 1088 Austin, Texas 78767

PROJECT INFORMATION:

·····

Project Name:Old Manor FlatsProject Case Manager:Jeremy SiltalaSite Plan No.:SP-2019-0605D